

Gambling Act 2005

Local Area Profile

This document accompanies the Statement of Policy and Principles 2025 - 2027

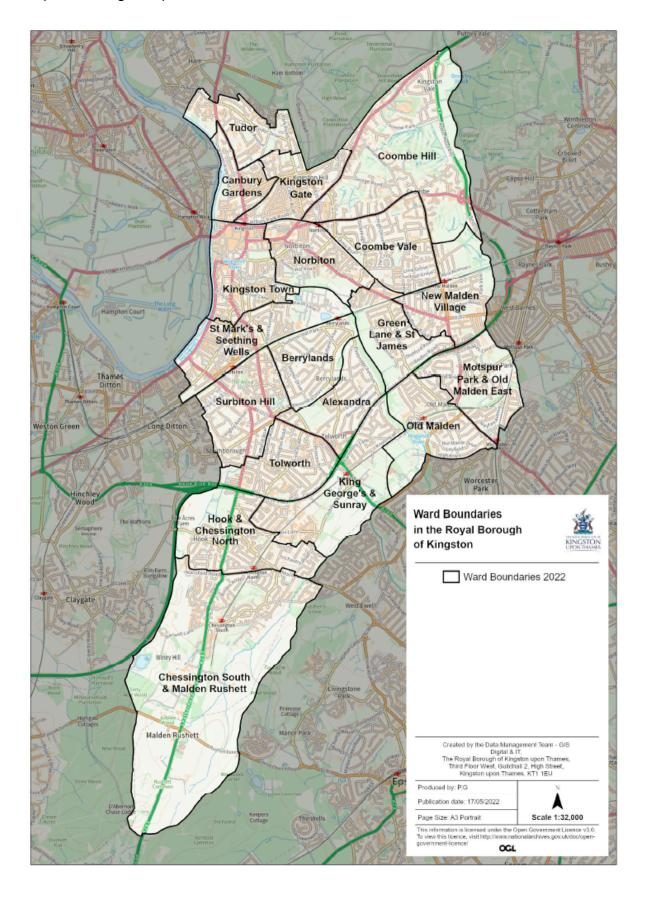
This document was published on: 20 December 2024

This page has been intentionally left blank

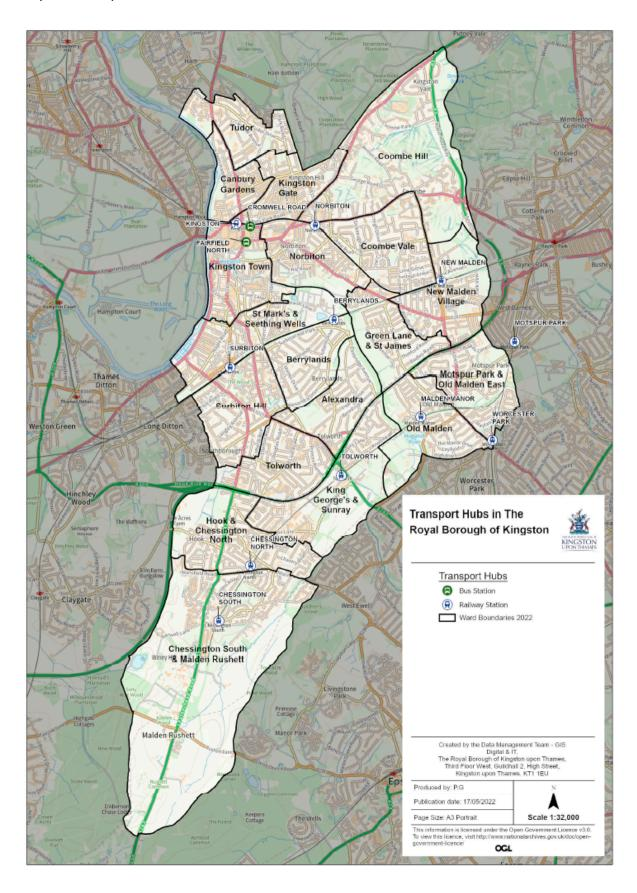
Contents

Map 1: Borough map	Page 4
Map 2: Transportation hubs and main roads	5
Map 3: Location of licensed venues	6
Map 4: Location of drug and alcohol services	7
Map 5: Education facilities and children's centres	8
Map 6: Income domain with gambling premises	9
Map 7: Employment domain with gambling premises	10

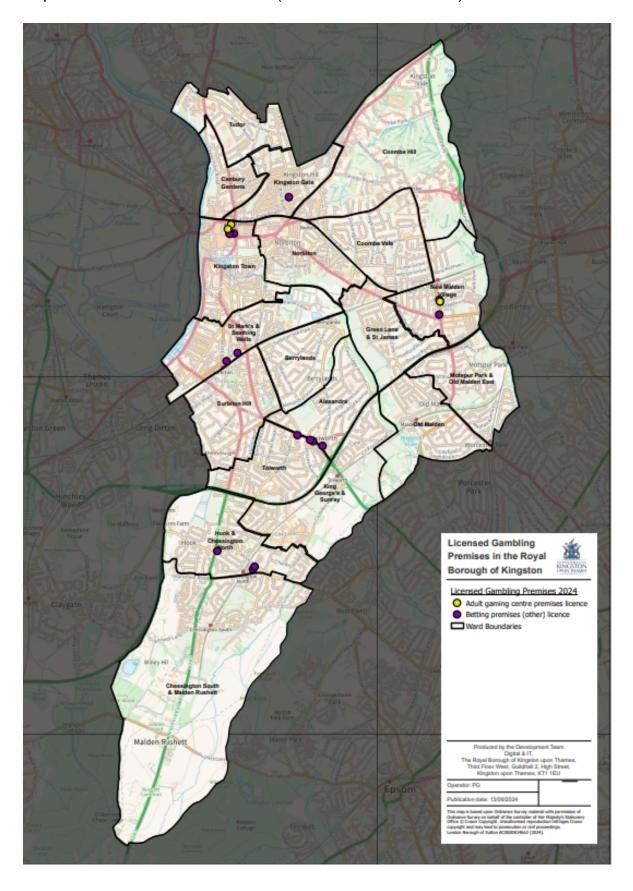
Map 1: Borough map



Map 2: Transportation Hubs and main roads



Map 3: Location of licensed venues (Correct on 26 June 2024)



Map 4: Location of drug and alcohol services

